

6 - 7 15 - 20

7 - 8 > 20

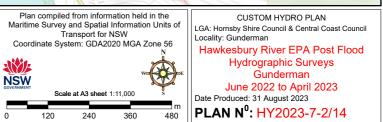
1 - 2

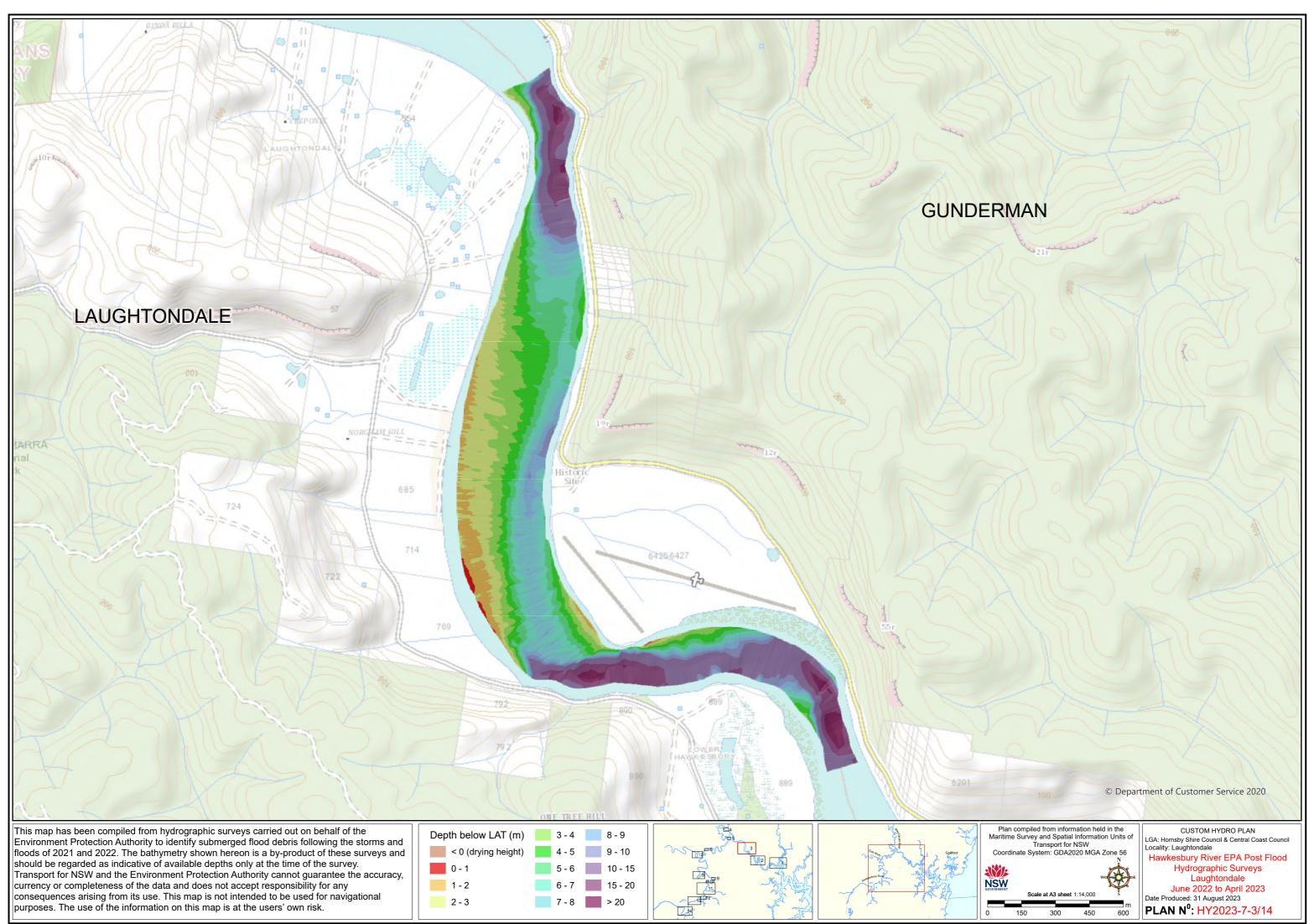
2 - 3

consequences arising from its use. This map is not intended to be used for navigational

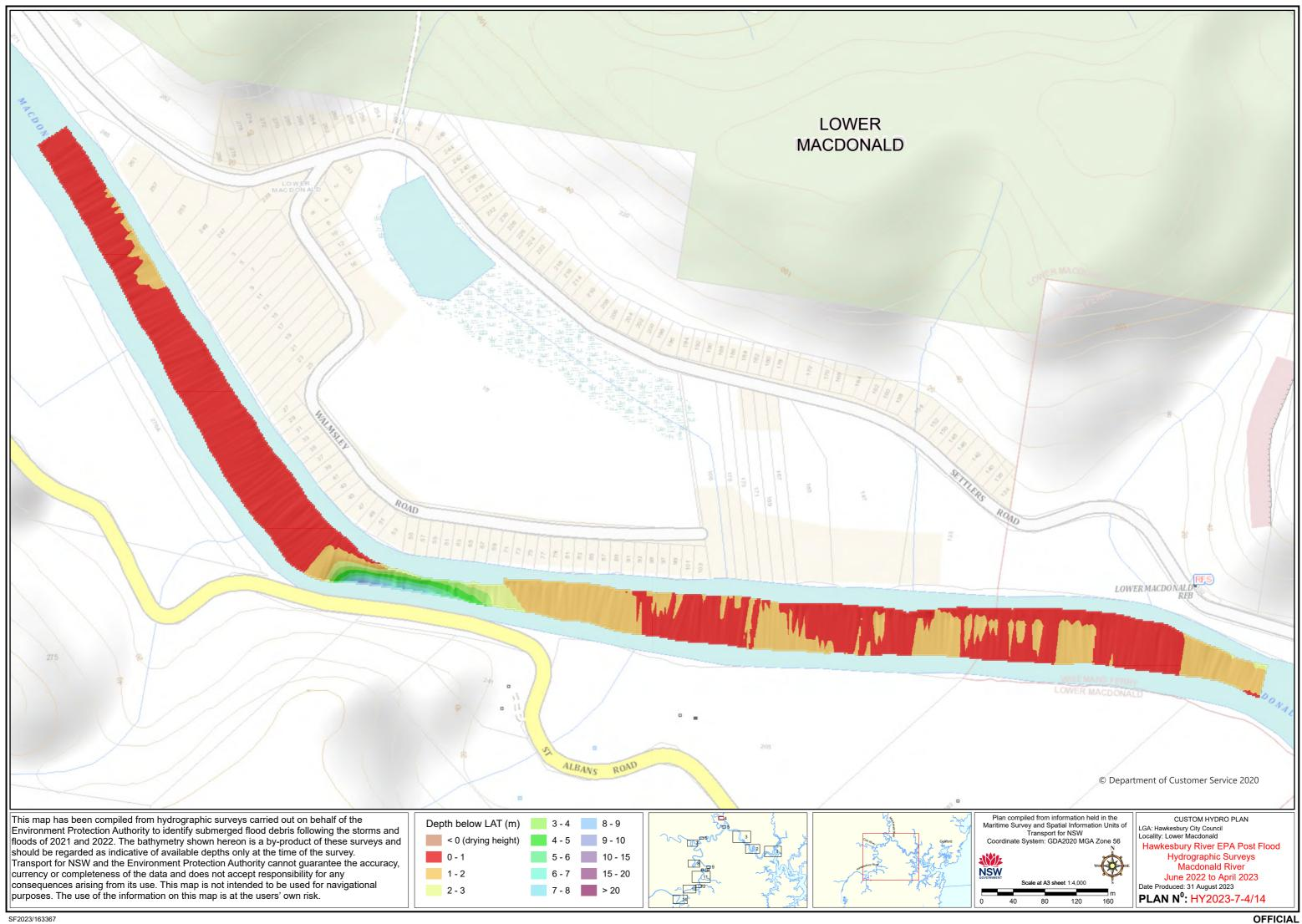
purposes. The use of the information on this map is at the users' own risk.

© Department of Customer Service 2020

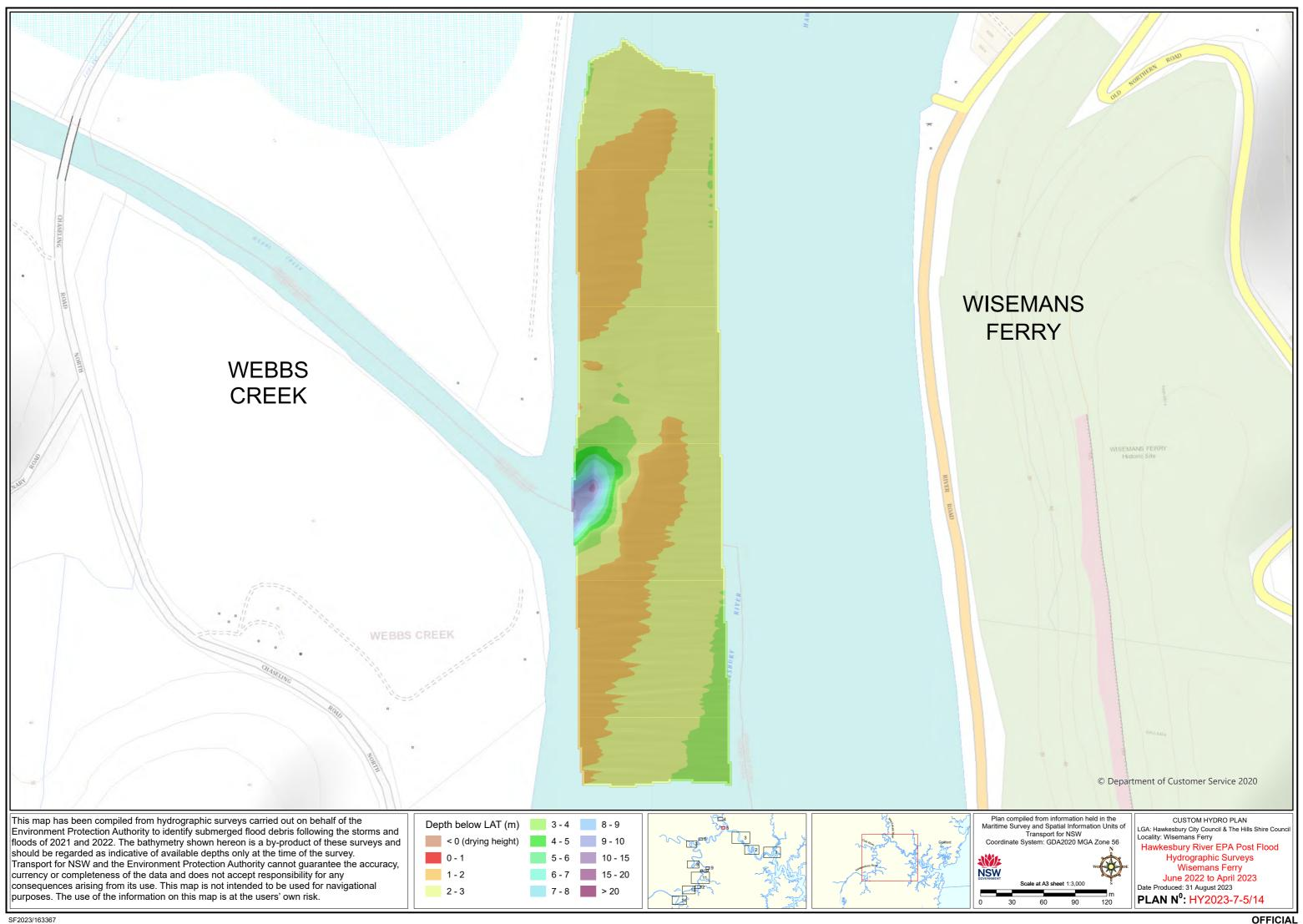


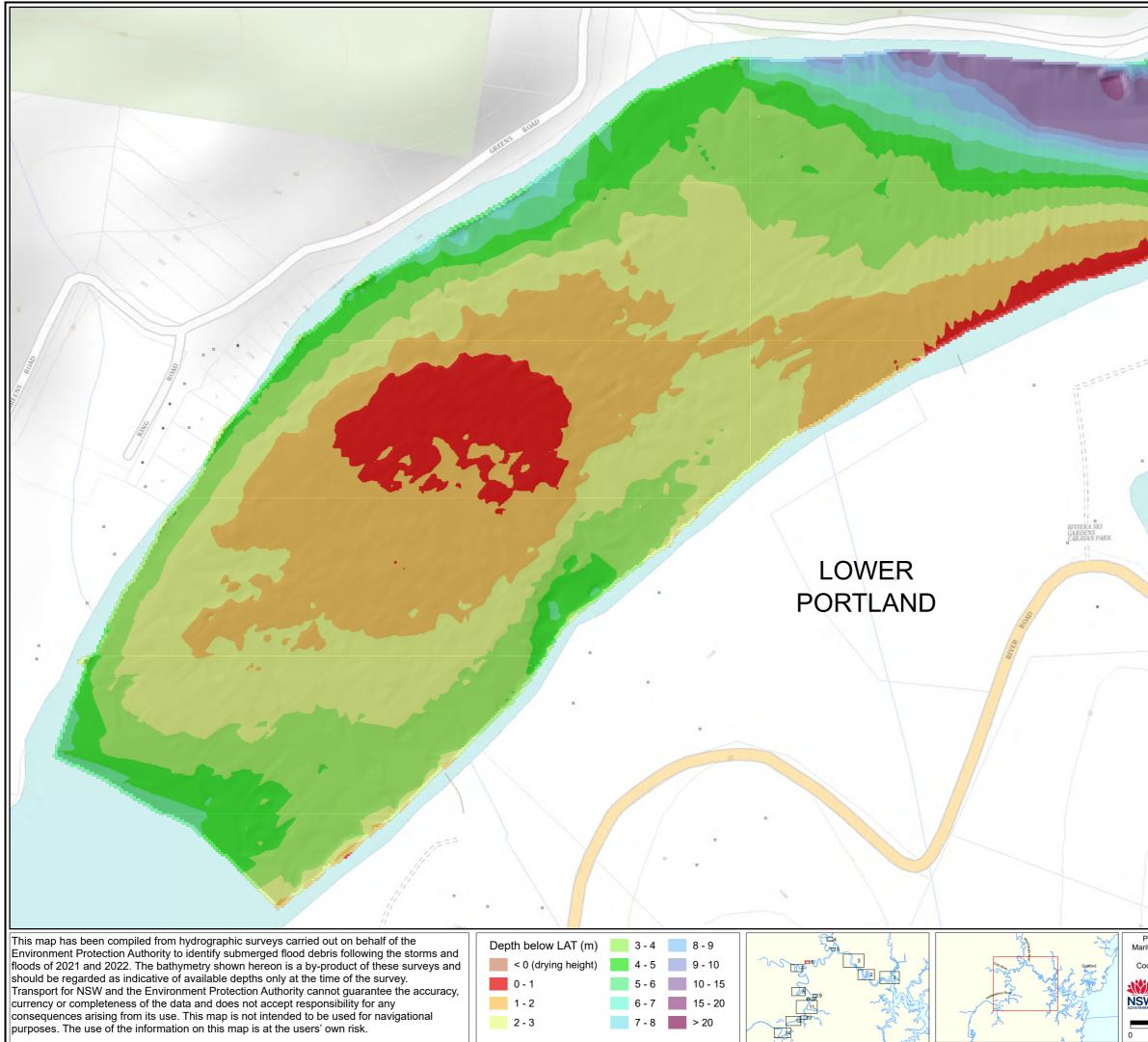


SF2023/163367



SF2023/163367



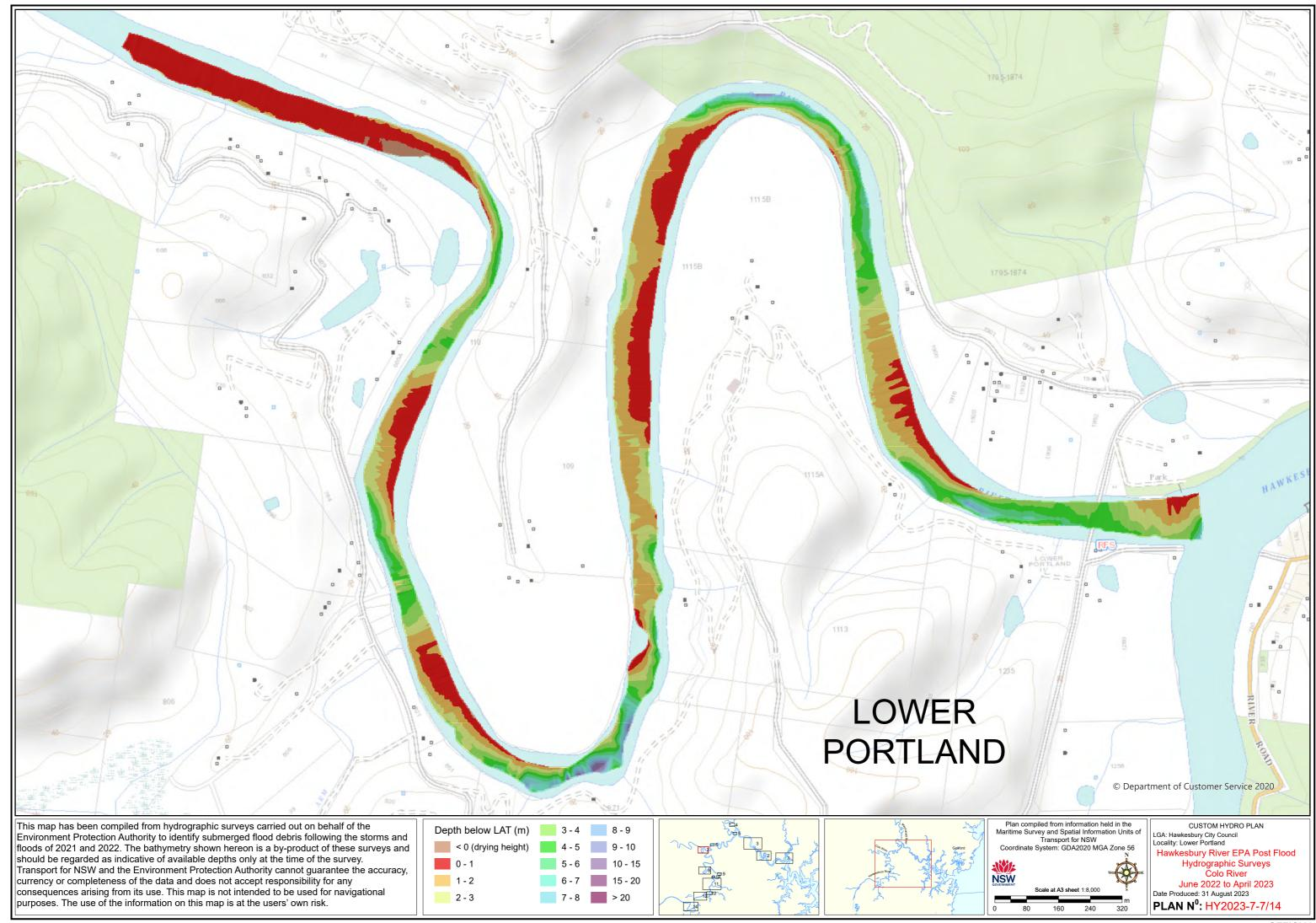


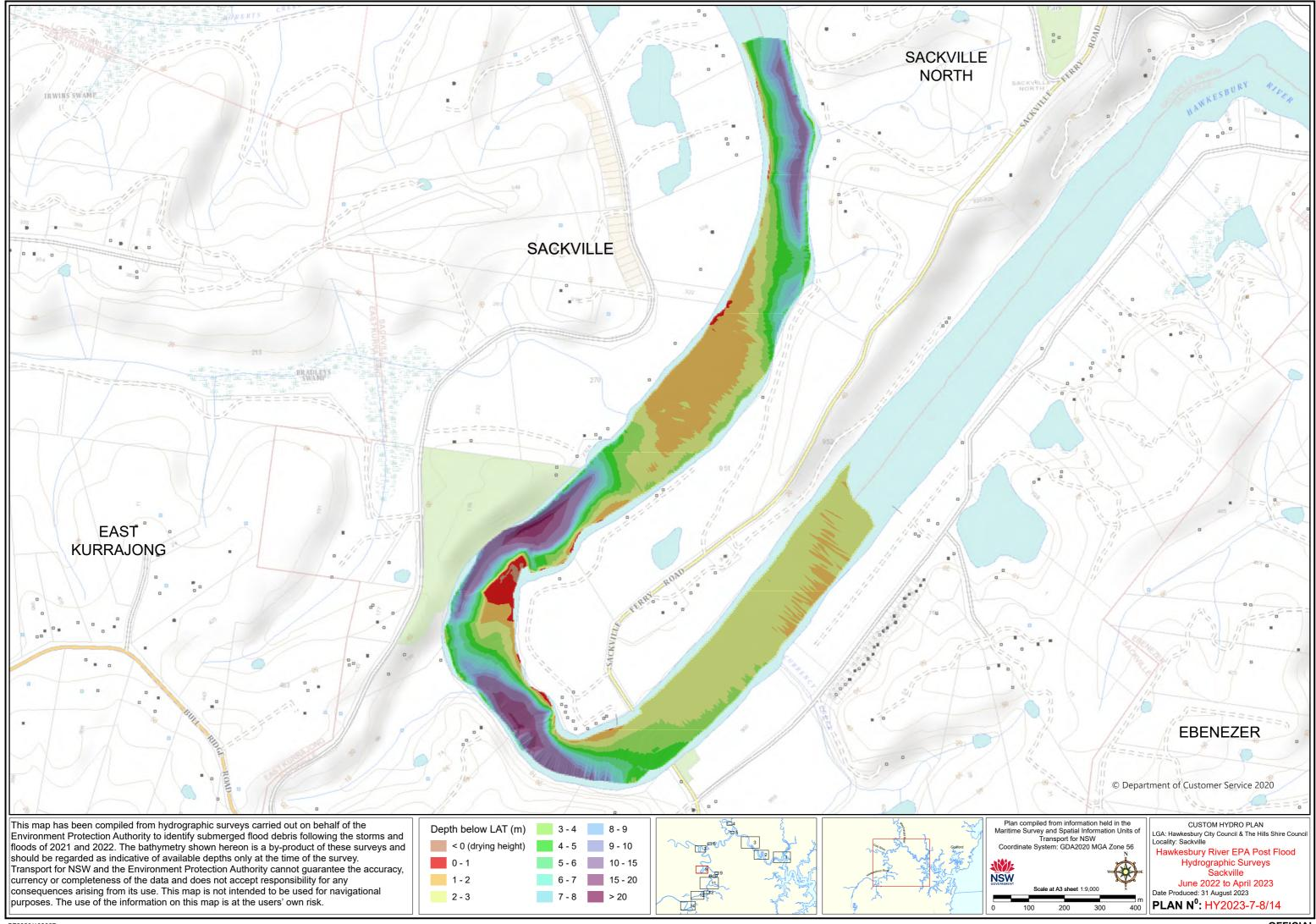
7 - 8 > 20

2 - 3

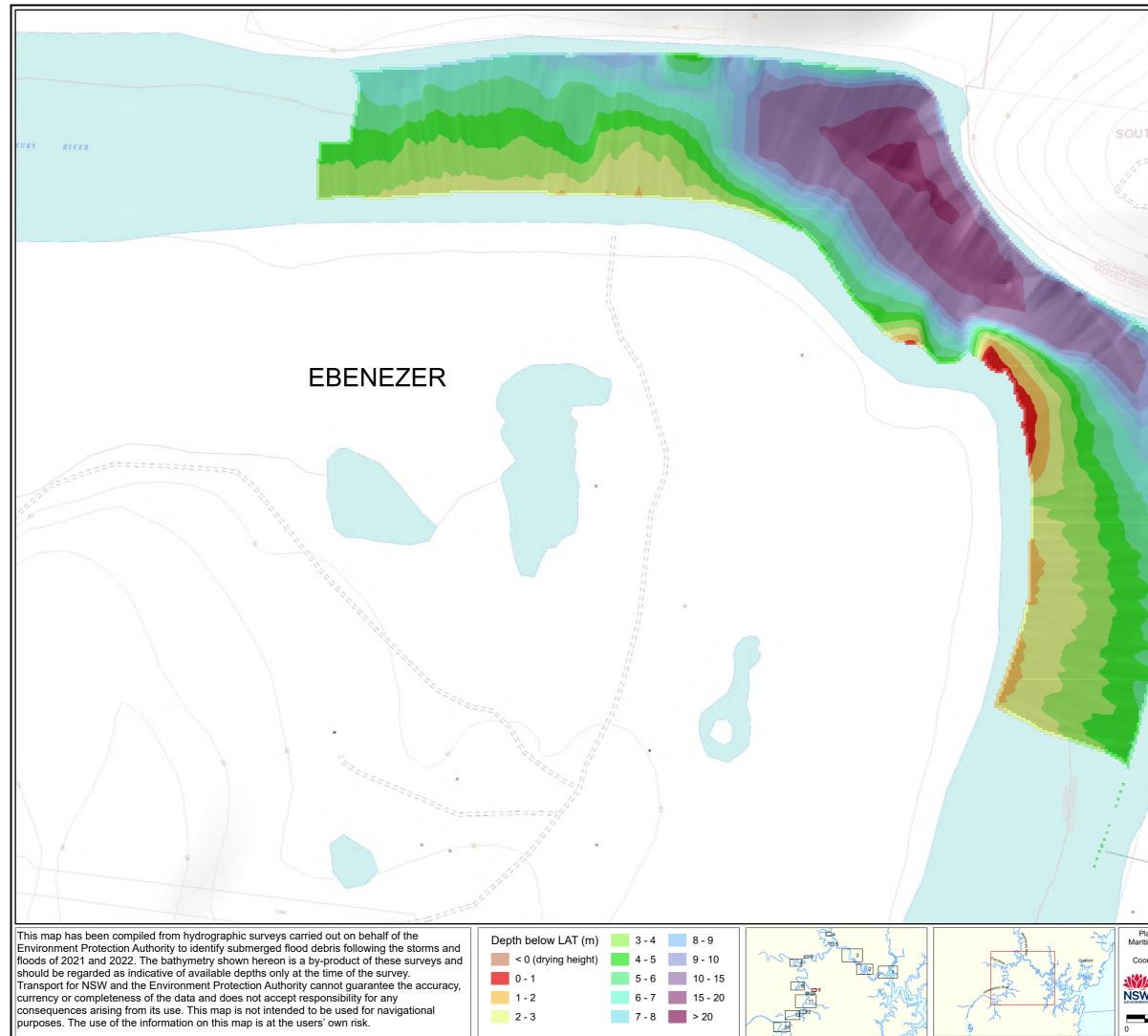
| // / | |
|--|--|
| | |
| | |
| | |
| | |
| | |
| | |
| | |
| | |
| | |
| | |
| | |
| | |
| | |
| | |
| | |
| | |
| | |
| | |
| | |
| | $\langle \rangle$ |
| | |
| | \sim |
| | \mathbf{A} |
| | |
| | |
| | a a |
| | |
| - | 1 |
| | X |
| | |
| | |
| | |
| | |
| | |
| | |
| | |
| | |
| | 1 |
| | |
| | |
| | |
| | |
| | |
| | |
| | |
| | |
| | |
| | |
| | |
| | |
| | |
| | |
| | |
| | |
| 1179 | |
| | × 1 1 1 1 |
| | |
| | |
| | |
| | |
| | tment of Customer Service 2020 |
| © Depar | then of customer service 2020 |
| | |
| Plan compiled from information held in the | |
| itime Survey and Spatial Information Units of | CUSTOM HYDRO PLAN LGA: Hawkesbury City Council & The Hills Shire Council |
| Transport for NSW pordinate System: GDA2020 MGA Zone 56 | LGA: Hawkesbury City Council & The Hills Shire Council Locality: Lower Portland |
| N | Hawkesbury River EPA Post Flood |
| W W | Hydrographic Surveys Lower Portland |
| | June 2022 to April 2023 |
| Scale at A3 sheet 1:3,000 š | June 2022 to April 2023 Date Produced: 31 August 2023 |
| 30 60 90 120 | PLAN №: HY2023-7-6/14 |
| | |

0





SF2023/163367



6 - 7 15 - 20

7 - 8 > 20

1 - 2

2 - 3

SF2023/163367

| 1 | | | (|
|--|--|---|---------------------|
| | | | 1====== |
| | | | |
| H MAROOTA | and the second s | ARREFERENCE. | |
| | :==" | | |
| 50 | | | |
| | | | (|
| * | | | |
| À | | | |
| 51 | SOUT | TH MARC | DOTA |
| | | | |
| | | | a the state |
| | 11111 | | |
| | - | | |
| | 2 | | |
| | | | |
| | | | |
| | | | |
| | | | |
| | | | |
| | | | |
| | © Depai | rtment of Customer Se | ervice 2020 |
| an compiled from informa me Survey and Spatial I Transport for N | nformation Units of ISW | CUSTOM HYE LGA: Hawkesbury City Count Locality: South Maroota | |
| rdinate System: GDA202 | | Hawkesbury River Hydrographic South Ma | c Surveys aroota |
| Scale at A3 sheet 1 | 3,000 | June 2022 to Date Produced: 31 August | April 2023 |

OFFICIAL

PLAN Nº: HY2023-7-9/14

120

| EBENEŽER | | | |
|--|---|---|--|
| | | CATTAI | |
| | | | |
| | | | |
| This map has been compiled from hydrographic surveys carried out on behalf of the Environment Protection Authority to identify submerged flood debris following the storms and floods of 2021 and 2022. The bathymetry shown hereon is a by-product of these surveys and should be regarded as indicative of available depths only at the time of the survey. Transport for NSW and the Environment Protection Authority cannot guarantee the accuracy, currency or completeness of the data and does not accept responsibility for any consequences arising from its use. This map is not intended to be used for navigational purposes. The use of the information on this map is at the users' own risk. | Depth below LAT (m) 3 - 4 8 < 0 (drying height) | 8 - 9 9 - 10 10 - 15 15 - 20 > 20 | |

